

Cambridge International Examinations

Cambridge International General Certificate of Secondary Education

GEOGRAPHY 0460/11

Paper 1 October/November 2014

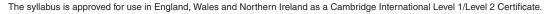
INSERT

1 hour 45 minutes

READ THESE INSTRUCTIONS FIRST

This Insert contains Photographs A, B and C and Fig. 1B for Question 1, and Photographs D and E for Question 3.

The Insert is **not** required by the Examiner.

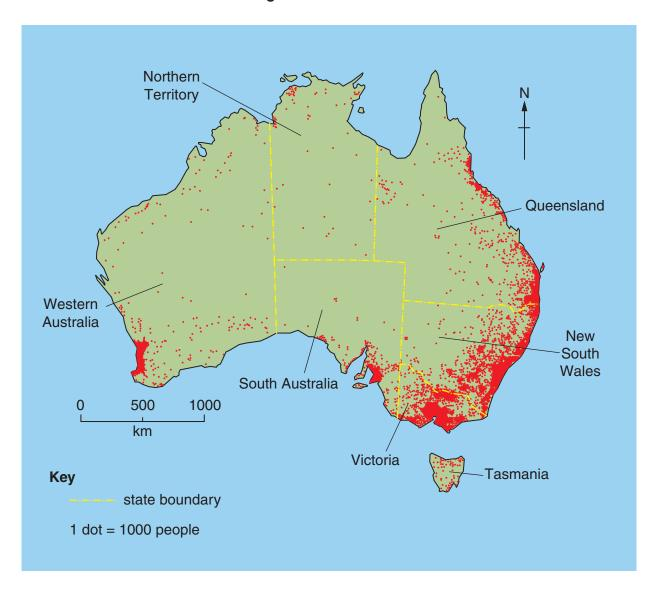




This document consists of **7** printed pages and **1** blank page.



Fig. 1B for Question 1



Photograph A for Question 1



4


Photograph B for Question 1




Photograph C for Question 1



Photograph D for Question 3



7
Photograph E for Question 3



BLANK PAGE

Copyright Acknowledgements:

Question 1 Fig. 1B © http://sgrhs.unisa.edu.au/student/prep_rural_prac/1-major_issues.htm

Question 1 Photographs A–C S. Sibley © UCLES.

Question 2 Fig. 2 http://www.meath.ie/CountyCouncil/Publications/PlanningandDevelopmentPublications/CountyMeathDevelopmentPlan2007-

2013-Adopted/

Question 2 Fig. 3 http://igeogers.weebly.com/changing-hic-cities.html

Question 3 Photographs D–E S. Sibley © UCLES.

Question 6 Fig. 10 http://www.westbasin.org/water-reliability-2020/planning/water-reliability

Permission to reproduce items where third-party owned material protected by copyright is included has been sought and cleared where possible. Every reasonable effort has been made by the publisher (UCLES) to trace copyright holders, but if any items requiring clearance have unwittingly been included, the publisher will be pleased to make amends at the earliest possible opportunity.

Cambridge International Examinations is part of the Cambridge Assessment Group. Cambridge Assessment is the brand name of University of Cambridge Local Examinations Syndicate (UCLES), which is itself a department of the University of Cambridge.

© UCLES 2014

0460/11/INSERT/O/N/14